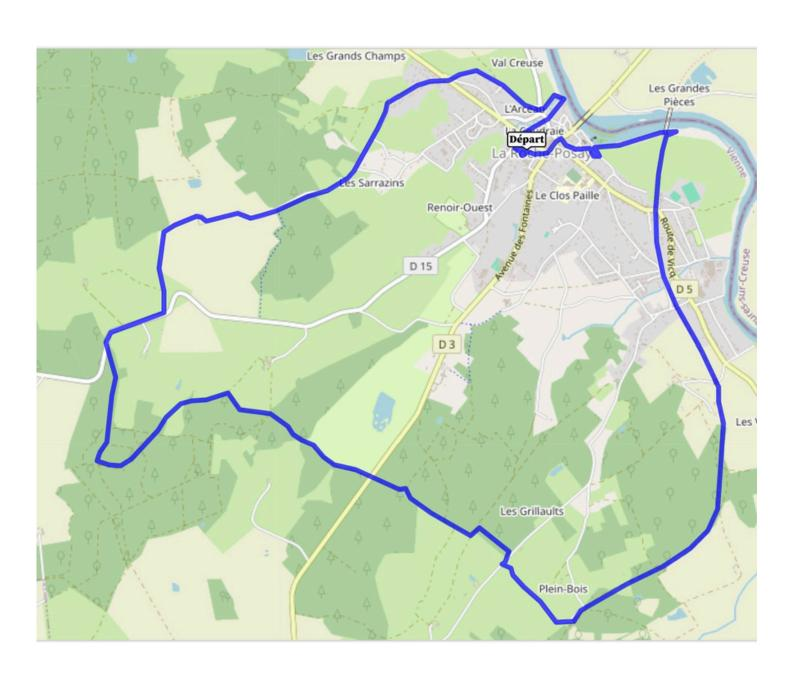
## YELLOW Circuit 14km







Step 1: Start from Rue Louis Caillaud. Go back up the street.



Step 2: Take a right onto Rue Renoir.



Step 3: Take the dead end opposite.



Step 4: At the exit of the stairs, take Rue de la Cale opposite. Go down the street.





Step 5: At the bottom of the street, turn left and cross the bridge to reach Rue des Tanneries. Go back up the street.



Step 6: Take Chemin du Boulereau and continue straight on until the roundabout.



Step 7: At the roundabout, take Rue des Terres Noires opposite. Continue straight for 2.7 km.

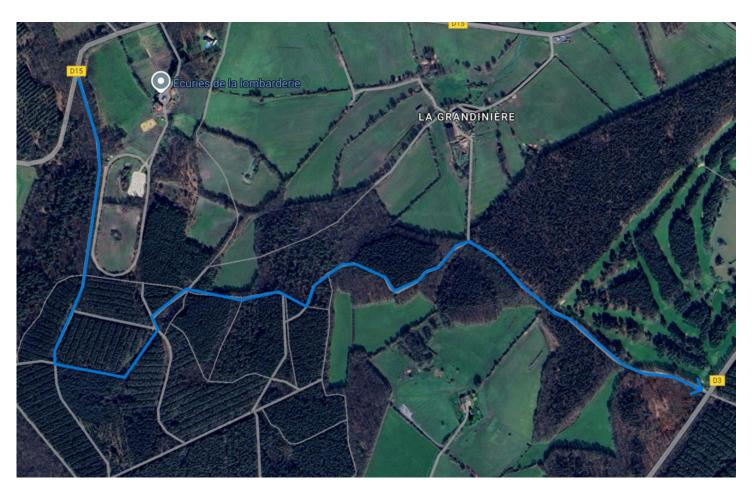


Step 8: At the intersection, turn right onto the D15 then continue straight for 450 m.






Step 9: Turn left onto the footpath and follow the route of the next stage.



Step 10: After turning, follow the footpath continue for 750 m and turn into the 3rd path on the left then follow the route indicated in the image until you reach the D3 (using Google Maps if necessary).





Step 11: Take the footpath opposite and follow the route of the next stage.



Step 12: Continue straight until you reach the road. Then turn right.



Step 13: Turn left onto the footpath. Then continue straight.



Step 14: Turn left onto the path of the old railway line and continue straight on for 3.1 km.





Step 15: Cross Avenue de la Gare and go straight onto Rue de la Baignade.



Step 16: Turn right and continue straight on until you reach Baignade.



Step 17: Turn left onto the footpath and continue straight ahead. At the end of the path, turn left onto Rue des Remparts.



Step 18: At the top of Rue des Remparts, turn right onto Rue des Noyers.





Step 19: Turn right onto Rue de Guyenne and continue straight on this street then onto Rue Dugesclin.



Step 20: Turn left onto Rue Bourbon and continue straight on until you reach Cour Pasteur.



Step 21: Cross the Place de la République to reach the Tourist Office.

