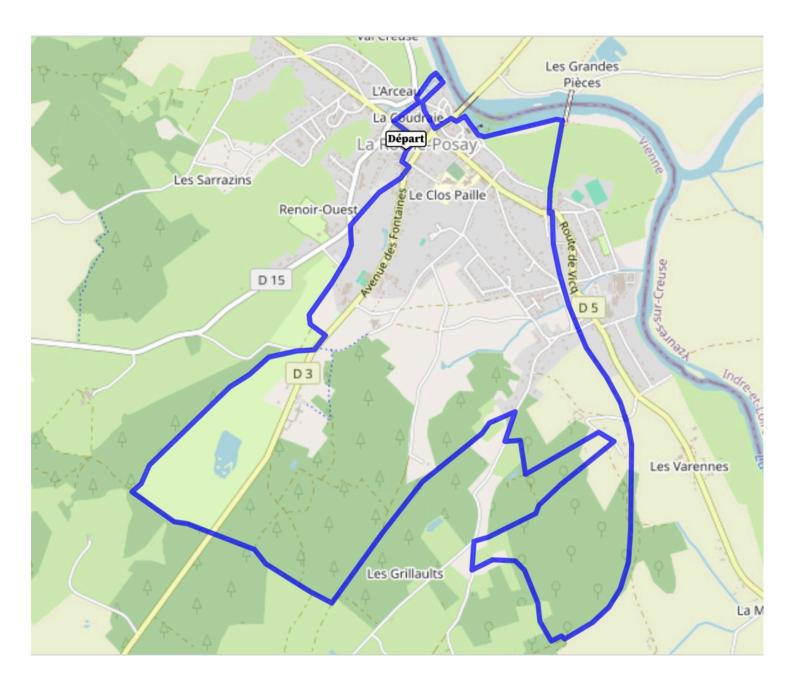
ORANGE Circuit 12.5km







Step 1: Depart from the Tourist Office. Go around Place de la République then turn right onto Cour Pasteur.



Step 2: Turn right onto Rue des Enfants de Troupes. Go back up the street.



Step 3: Take a left onto Chemin du Golf.



Step 4: Continue straight on Chemin de la Tuilerie.





Step 5: At the stop sign, turn right onto Rue du Dr Benjamin Bord. Then continue straight for 100 m.



Step 6: Turn right onto the street, then continue straight to the next stop.




Step 7: Turn left onto the footpath and continue straight into the forest.

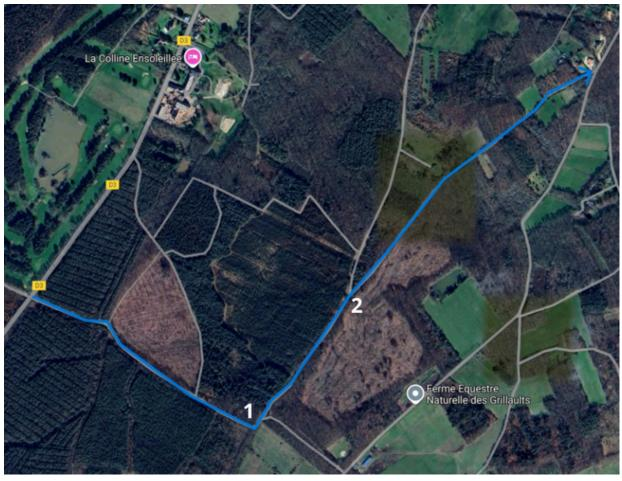


Step 8: At the end of the path, turn left and continue straight on the "La Grandinière" path





Step 9: At the intersection, continue straight on the footpath and follow the instructions in step 10.



Step 10: Continue straight.

1) Turn left onto the path, then go straight.

2) Turn right, ignoring the passage on the left, and continue straight until the next stop.



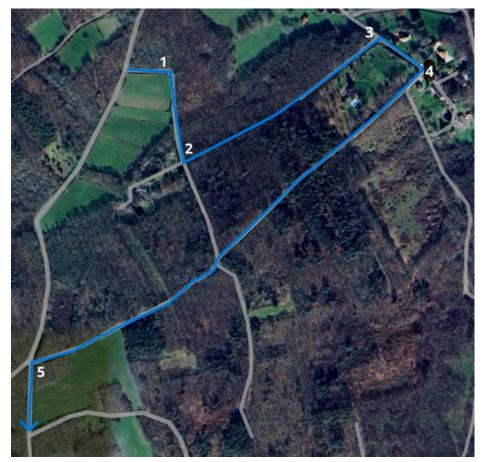


Step 11: At the intersection, turn right onto Pointe du Pré Copelin.



Step 12: Turn left onto the path and follow the instructions in step 13.





Step 13: Continue straight then turn right (1).

- 2) Turn left onto the path and continue straight.
- 3) Turn right then continue for 100 m.
- 4) Turn right then continue straight for 900 m.
- 5) Turn left onto the road and go straight for 130 m.




Step 14: Turn left onto the path.



Step 15: Turn left and take the Ligne footpath from Châtellerault to Launay. Continue straight for 2.4 km.





Step 16: Cross Avenue de la Gare and take Rue de la Baignade.



Step 17: Turn right onto Rue de la Baignade and go straight on.



Step 18: At Baignade, turn left and take the footpath.



Step 19: At the end of the path, turn right onto Rue des Remparts and continue straight on.





Step 20: Turn right onto Rue Notre Dame.



Step 21: Turn left onto Rue Bourbon and pass under the city gate.



Step 22: After the city gate, turn right into Rue de Falk.




Step 23: Before the bridge, turn right onto Rue de la Cale. Go down the street.





Step 24: At the bottom of the street, turn left and cross the bridge to reach Rue des Tanneries. Go back up the street.



Step 25: At the top of the street, turn left and cross the bridge.



Step 26: After the bridge, turn right and go down the stairs to reach the Parc des Confluences. Cross the park.





Step 27: At the exit of the park, turn left onto Rue Pierre Denis Rousseau.



Step 28: Turn right onto Boulevard Victor Hugo to reach the Tourist Office.

